:14253377046

P.3/5

9.	Existing and Proposed Lot Information:		
	Original Parcel Numbers & Acreage	New Acreage (1 parcel number per line)	
		(Survey Vol, Pg)	
	922334 (0.51 ac)	1.02 AC	-
			_
	032334 (0.50 ac)		
	APPLICANT IS: OWNER PURCHAS	SER LESSEEOTHER	
10.	Application is hereby made for permit(s) to authori with the information contained in this application information is true, complete, and accurate. I for proposed activities. I hereby grant to the agencia above-described location to inspect the proposed and	ize the activities described herein. I certify that I am in, and that to the best of my knowledge and belurther certify that I possess the authority to under es to which this application is made, the right to end or completed work.	ief such take the enter the
	correspondence and notices will be transmitted to t ent or contact person, as applicable.	the Land Owner of Record and copies sent to the au	<u>inonzea</u>
Signati (REQI	ure of Authorized Agent: JRED if indicated on application Little A. Cully -	Date: 9-28-15	TO COMPANY TO SERVICE OF THE PARTY OF THE PA
Signat (Requi	ure of Land Owner of Record red for application submittal):	Date: 9/29/5	TAS COUNTY ODS
to a particular of			
Tax St	atus: Yand in Mil By:	Office Review Out out Treasurer's Office	_
s Po	ercel combination ha	as met all requi	rements
1citt	itas country Planning		
Kar	yeu & Hathawarf		



KITTITAS COUNTY COMMUNITY DEVELOPMENT SERVICES

411 N. Ruby St., Suite 2, Ellensburg, WA 98926 CDS@CO.KITTITAS.WA.US Office (509) 962-7506 Fax (509) 962-7682

"Building Partnerships - Building Communities"

November 30, 2015

Cruse & Associates PO Box 959 Ellensburg, WA 98926

RE: Reykdal Parcel Combination CB-15-00012

Karpee K ta Phaway

Dear Mr. Beach,

Kittitas County Community Development Services has reviewed the proposed parcel Combination and hereby grants **final approval** to the referenced application. A final packet has been submitted to the Assessor's Office on November 30, 2015 to finalize the parcel combination.

If you have any questions or need assistance, please contact our office at 509-926-7079.

Sincerely,

Kaycee Hathaway Staff Planner

From: Michael Flory

Sent: Wednesday, November 04, 2015 11:45 AM

To: Kaycee Hathaway

Subject: RE: Notice of Application: CB-15-00012 Reykdal

November 4, 2015

Kaycee Hathaway Staff Planner Kittitas County Community Development Services 411 No Ruby Street, Suite 2 Ellensburg WA 98926

RE: Reykdal CUP (CB-15-00012)

Dear Ms. Hathaway,

Thank you for the opportunity to comment on the above listed Parcel Combination Permit Application.

After review of the application, I have the following comments:

1. The building would still need to meet current setback requirements for this zone. Property lines are required to be identified and strung or otherwise made visually apparent for measurement to the structure.

Please don't hesitate to contact me should you have any further questions.

Michael Flory Certified Building Official

Kittitas County Community Development Services 411 N Ruby Street Suite 2 Ellensburg, WA 98926 mike.flory@co.kittitas.wa.us

P: 509.933.8222 F: 509.962.7682



"Building Partnerships-Building Communities"

From: Kaycee Hathaway

Sent: Tuesday, November 03, 2015 8:45 AM

To: Christina Wollman; Brenda Larsen; Holly Myers; Michael Flory

Subject: Notice of Application: CB-15-00012 Reykdal

Please review the following application. Comments are due by November 18, 2015.

Kaycee K Hathaway Kittitas County Community Development Services/ Planner I

Phone: (509) 962-7079

Email: kaycee.hathaway@co.kittitas.wa.us

Notice: All email sent to this address will be received by the Kittitas County email system and may be subject to public disclosure under Chapter 42.56 RCW and to archiving and review.

message id: 38eb45916c6dcbdac24bb8719d004a14

From: Holly Myers

Sent: Tuesday, November 03, 2015 5:20 PM

To: Kaycee Hathaway

Subject: RE: Notice of Application: CB-15-00012 Reykdal

Public Health has no comments on this parcel combination.

Holly R. Myers Invironmental Health Supervisor

Kittitas County Public Health Department P-(509)962-7005 Holly.myers@co.kittitas.wa.us

Make it a great day!

From: Kaycee Hathaway

Sent: Tuesday, November 03, 2015 8:45 AM

To: Christina Wollman; Brenda Larsen; Holly Myers; Michael Flory

Subject: Notice of Application: CB-15-00012 Reykdal

Please review the following application. Comments are due by November 18, 2015.

CB-15-00012 Reykdal

Kaycee K Hathaway Kittitas County Community Development Services/ Planner I

Phone: (509) 962-7079

Email: kaycee.hathaway@co.kittitas.wa.us

Notice: All email sent to this address will be received by the Kittitas County email system and may be subject to public disclosure under Chapter 42.56 RCW and to archiving and review.

message id: 38eb45916c6dcbdac24bb8719d004a14

From: Christina Wollman

Sent: Tuesday, November 03, 2015 8:55 AM

To: Kaycee Hathaway

Subject: RE: Notice of Application: CB-15-00012 Reykdal

Hi Kaycee,

I have no comments for this proposal.

Christina Wollman, AICP CFM
[p] 509.962.7051 | [f] 509.962.7663

From: Kaycee Hathaway

Sent: Tuesday, November 03, 2015 8:45 AM

To: Christina Wollman; Brenda Larsen; Holly Myers; Michael Flory

Subject: Notice of Application: CB-15-00012 Reykdal

Please review the following application. Comments are due by November 18, 2015.

CB-15-00012 Reykdal

Kaycee K Hathaway Kittitas County Community Development Services/ Planner I

Phone: (509) 962-7079

Email: kaycee.hathaway@co.kittitas.wa.us

Notice: All email sent to this address will be received by the Kittitas County email system and may be subject to public disclosure under Chapter 42.56 RCW and to archiving and review.

message id: 38eb45916c6dcbdac24bb8719d004a14

From: Kaycee Hathaway

Sent: Tuesday, November 03, 2015 8:45 AM

To: Christina Wollman; Brenda Larsen; Holly Myers; Michael Flory

Subject: Notice of Application: CB-15-00012 Reykdal

Please review the following application. Comments are due by November 18, 2015.

CB-15-00012 Reykdal

Kaycee K Hathaway Kittitas County Community Development Services/ Planner I

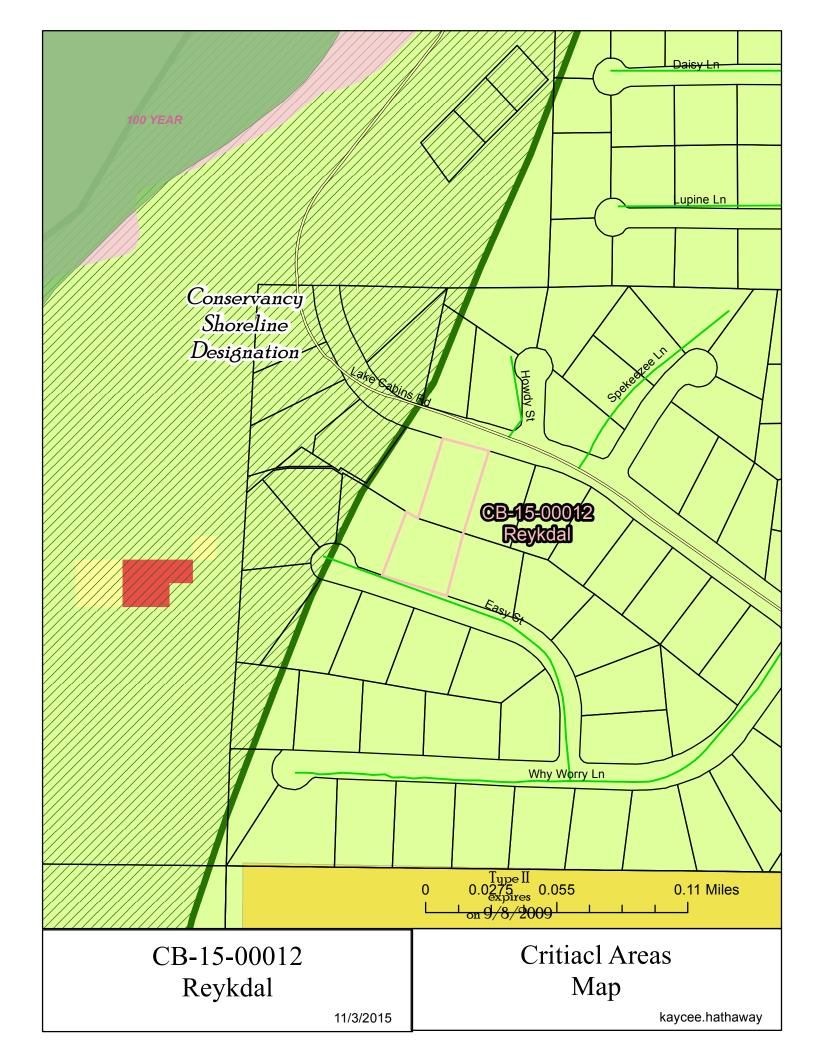
Phone: (509) 962-7079

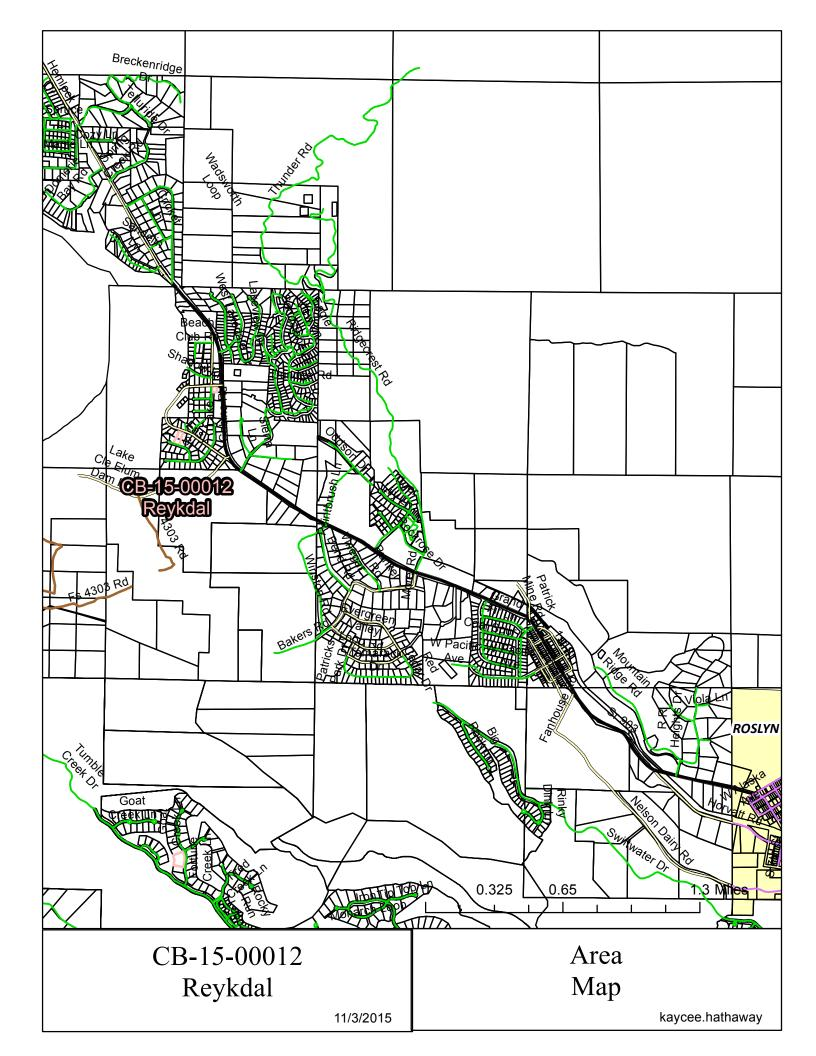
Email: <u>kaycee.hathaway@co.kittitas.wa.us</u>

Critical Areas Checklist

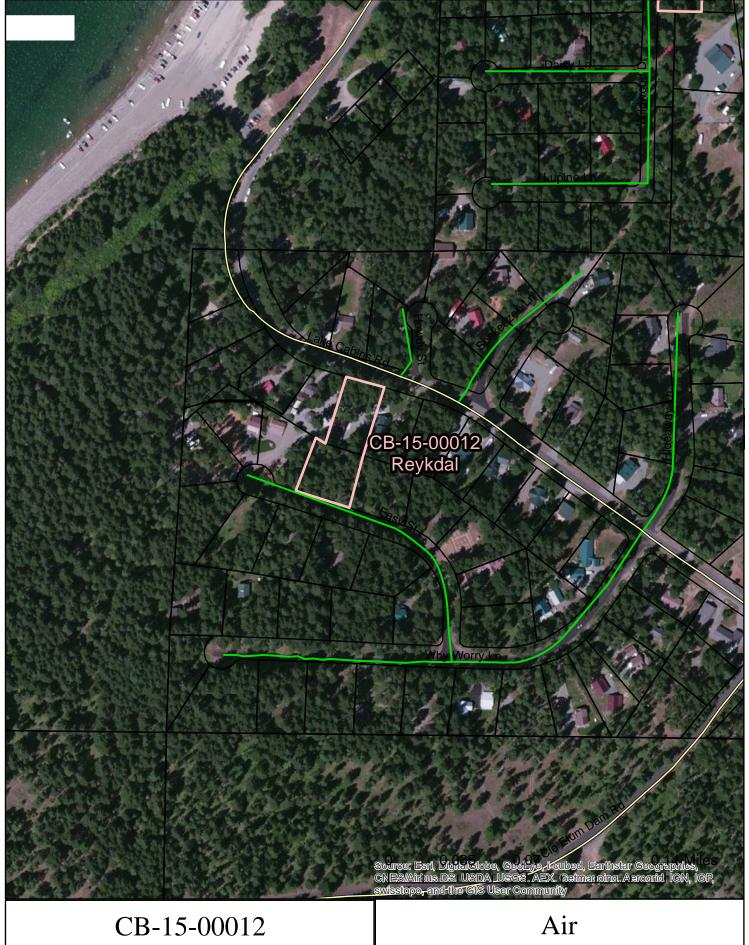
Tuesday, November 03, 2015 Application File Number | CB-15-00012 м Planner Kaycee Hathaway ✓ No □ Yes Is SEPA required ☐ Yes ✓ No Is Parcel History required? What is the Zoning? Rural Rec H_/ \square No ✓ Yes Is Project inside a Fire District? If so, which one? Fire District 6 \square Yes ✓ No Is the project inside an Irrigation District? If so, which one? □ Yes ✓ No Does project have Irrigation Approval? Which School District? Cle Elum-Roslyn ✓ No □ Yes Is the project inside a UGA? If so which one? ✓ No ☐ Yes Is there FIRM floodplain on the project's parcel? If so which zone? What is the FIRM Panel Number? ✓ No \square Yes Is the Project parcel in the Floodway? ✓ No If so what is the Water Body? What is the designation? \square Yes ✓ No Does the project parcel contain a Classified Stream? If so what is the Classification? \square Yes ✓ No Does the project parcel contain a wetland? If so what type is it? □ Yes ✓ No Does the project parcel intersect a PHS designation? If so, what is the Site Name? Is there hazardous slope in the project parcel? \square Yes ✓ No If so, what type?

Does the project parcel abut a DOT road?
If so, which one?
Does the project parcel abut a Forest Service road? ☐ Yes ✓ No
If so, which one?
Does the project parcel intersect an Airport overlay zone ? \square Yes \square No
If so, which Zone is it in?
Does the project parcel intersect a BPA right of way or line? ☐ Yes ✓ No
If so, which one?
Is the project parcel in or near a Mineral Resource Land? ☐ Yes ✓ No
If so, which one?
Is the project parcel in or near a DNR Landslide area? ☐ Yes ☑ No
If so, which one?
Is the project parcel in or near a Coal Mine area? ☐ Yes ☑ No
What is the Seismic Designation? D1
Does the Project Application have a Title Report Attached? \Box
Does the Project Application have a Recorded Survey Attached? \Box
Have the Current Years Taxes been paid? \Box







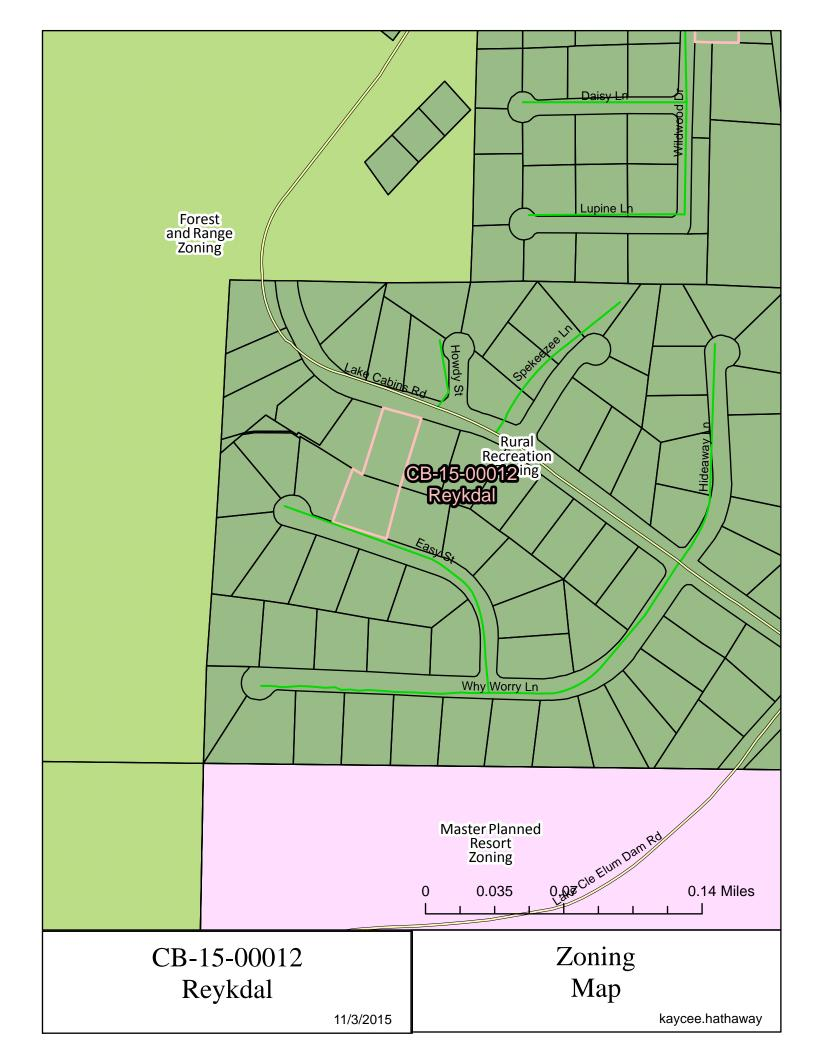


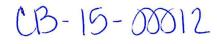
Reykdal

11/3/2015

Photo

kaycee.hathaway







KITTITAS COUNTY COMMUNITY DEVELOPMENT SERVICES

411 N. Ruby St., Suite 2, Ellensburg, WA 98926 CDS@CO.KITTITAS.WA.US Office (509) 962-7506 Fax (509) 962-7682

"Building Partnerships - Building Communities"

PARCEL COMBINATION APPLICATION (The process of combining two or more parcels, per KCC Title 16)

Please type or print clearly in ink. Attach additional sheets as necessary. Pursuant to KCC 15A.03.040, a complete application is determined within 28 days of receipt of the application submittal packet and fee. The following items must be attached to the application packet.

REQUIRED ATTACHMENTS

N	ote:	a	separate	application	must	be	filed	for	each	combination	request.

- Unified Site Plan of existing lot lines and proposed lot lines with distances of all existing structures, access points, well heads and septic drainfields. Signatures of all property owners.
- Legal descriptions of the proposed lots.
- Project narrative description including at minimum the following information: project size, location, water supply, sewage disposal and all qualitative features of the proposal; include every element of the proposal in the description.
- SEPA Checklist (if not exempt per KCC 15.04 or WAC 197-11-800)
 - Please pick up a copy of the SEPA Checklist if required)

OPTIONAL ATTACHMENTS

- An original survey of the current lot lines. (Please do not submit a new survey of the proposed adjusted or new parcels until after preliminary approval has been issued.)
- Assessor Compas Information about the parcels.

APPLICATION FEE:

Community Development Services

Total fees due for this application (Check made payable to KCCDS)

FOR STAFF USE ONLY

APPLICATION RECEIVED BY: (CDS STAFF SIGNATURE)

RECEIPT#

DATE STAMP HERE

GENERAL APPLICATION INFORMATION

8.	Land Use Information		
7.	Property size: 0.51	and 0.50 ac	(acres)
6.	Tax parcel numbers:	922334 and 032334	
5.	Legal description of p Lots 6 and 20, Wild	roperty (attach additional sheets as necessary): dwood	
	City/State/ZIP:	Ronald, WA 98940	
	Address:	Easy Street/430 S. Lake Cabins Rd.	
4.	Street address of prop	perty:	
	Email Address:		
	Day Time Phone:		CDS COUNTY
	City/State/ZIP:		SEP 8 0 200 KITTITAS COUNTY
	Mailing Address:		CLD .
	Name:		FECTIVE OF
3.		ss and day phone of other contact person wner or authorized agent.	
	Email Address:	cruseandassoc@kvalley.com	
	Day Time Phone:	(509) 962-8242	s
	City/State/ZIP:	Ellensburg, WA 98926	
	Mailing Address:	P.O. Box 959	
	Agent Name:	Chuck Cruse, Cruse & Associates	,
2.		es and day phone of authorized agent, if different from land is indicated, then the authorized agent's signature is required j	
	Email Address:		z
	Day Time Phone:	(425) 337-2429	
	City/State/ZIP:	Everett, WA 98208-203	
	Mailing Address:	8908 Eastview Avenue	
	Name:	Gordon & Janice Reykdal/KKG Asset Holdings Inc	
1.		e(s) required on application form.	

:14253377046

P.3/5

9.	Existing and Proposed Lot information:	
	Original Parcel Numbers & Acreage	New Acreage (1 parcel number per line)
		(Survey Vol, Pg)
	922334 (0.51 ac)	1.02 AC
	032334 (0.50 ac)	
	APPLICANT IS: OWNER PURCHAS	TER LESSEEOTHER
10. <u>41</u> eg	with the information contained in this application information is true, complete, and accurate. I find proposed activities. I hereby grant to the agenciabove-described location to inspect the proposed are	ze the activities described herein. I certify that I am familiar in, and that to the best of my knowledge and belief such urther certify that I possess the authority to undertake the est to which this application is made, the right to enter the ed or completed work. The Land Owner of Record and copies sent to the authorized
Signat	ure of Authorized Agent:	Date:
(REQI	UIRED if indicated on application	
x_/_	liales a. Cury.	9-28-15 SED 8-18
Signat	ure of Land Owner of Record ired for application submittal):	Date:
X	and the application stormation.	9/29/15 PATHIAS COUNTY ODS
No. de proposition de la constitución de la constit		
		Office Review
Tax St		Date:
	is in a second	Andy Areassas S Crises

Reykdal Project Narrative:

This application will combine Lot 6 and Lot 20, Wildwood II. Combined parcel will be 1.02 acres with community water and existing septic system. See the attached preliminary map for additional information.







SIMPLE SEARCH SALES SEARCH COUNTY HOME PAGE CONTACT DISCLAIMER

PAYMENT CART(0)

Marsha Weyand Kittitas County Assessor 205 W 5th Ave Ste 101 Ellensburg WA 98926

Assessor Treasurer Appraisal MapSifter

Parcel

Parcel#: 922334

Owner Name: REYKDAL, GORDON & JANICE

DOR Code:

91 - Undeveloped - Land

Address1:

Situs:

EASY ST RONALD

Address2: City, State:

8908 EASTVIEW AVE

Map Number:

20-14-02054-0020

EVERETT WA

Status:

Zip:

98208-2303

Description: ACRES .51, WILDWOOD #2 LT 20 SEC. 2; TWP. 20; RGE. 14;

Comment: S

2015 Market Value

SENT OFFICIAL NOTICE OF VALUE, 9/5/2014; 14 FOR 15

2015 Assessment Data

Land:	\$72,500	Land:	\$72,500
Improvements:	\$850	Improvements:	\$850
Permanent Crop:	\$0	Permanent Crop:	\$0
Total	\$73,350	Total	\$73,350

District:	40 - COR SD404 F06 H02 CO COF ST
Current Use/DFL:	No
Senior/Disability Exemption:	No
Total Acres:	0.51000

Ownership

2015 Taxable Value

Owner's Name	Ownership %
REYKDAL, GORDON & JANICE	100 %

Sales History

Sale Date	Sales Document	# Parcels	Excise #	Grantor	Grantee	Price
08/30/13	2013-1520	1	2013-1520	SIMMONS, DAVID E.	REYKDAL, GORDON & JANICE	\$95,000

Building Permits

Permit No.	Date	Description	Amount
2013-00589	11/6/2013	0% GARGE 1500 SQFT, BONUS RM 410 SQFT	\$90,783.00

Historical Valuation Info

Year	Billed Owner	Land	Impr.	PermCrop Value	Total	Exempt	Taxable
2015	REYKDAL, GORDON & JANICE	\$72,500	\$850	\$0	\$73,350	\$0	\$73,350
2014	REYKDAL, GORDON & JANICE	\$72,500	\$850	\$0	\$73,350	\$0	\$73,350
2013	SIMMONS, DAVID E.	\$65,000	\$850	\$0	\$65,850	\$0	\$65,850
2012	SIMMONS, DAVID E.	\$65,000	\$850	\$0	\$65,850	\$0	\$65,850
2011	SIMMONS, DAVID E.	\$65,000	\$850	\$0	\$65,850	\$0	\$65,850

View Taxes

Parcel Comments

I	
Date	Comment

09/10/14	SENT OFFICIAL NOTICE OF VALUE, 9/5/2014; 14 FOR 15
11/14/13	SENT OFFICIAL NOTICE OF VALUE, 11/14/2013; 13 FOR 14
11/19/10	SENT CHANGE OF VALUE NOTICE, 11/19/2010; 10 FOR 11
11/29/06	SENT CHANGE OF VALUE NOTICE 11/29/06; 06 FOR 07

Property Images

No images found.

1.0.5642.25433 TX_RollYear_Search: 2015





SIMPLE SEARCH SALES SEARCH COUNTY HOME PAGE CONTACT DISCLAIMER

PAYMENT CART(0)

Marsha Weyand Kittitas County Assessor 205 W 5th Ave Ste 101 Ellensburg WA 98926

Assessor Treasurer Appraisal MapSifter

Parcel

Parcel#: 032334

2015 Market Value

Owner Name: KKG ASSET HOLDINGS LLC

DOR Code:

19 - Residential - Vacation and Cabin

Address1:

8908 EASTVIEW AVE

Situs: Map Number: 430 S LAKE CABINS RD RONALD

Address2:

.....

20-14-02054-0006

City, State:

EVERETT WA

Status:

Zip:

98208

Description:

ACRES .50, WILDWOOD II; LOT 6 SEC. 2; TWP. 20; RGE. 14

Comment:

SENT OFFICIAL NOTICE OF VALUE, 9/5/2014; 14 FOR 15

	■ 1 10 1 1 1 1 1 1 1 1 1 1 1 1 1 1 1 1 1	-
2015	Assessment	Data

Land:	\$72,500	Land:	\$72,500
Improvements:	\$80,480	Improvements:	\$80,480
Permanent Crop:	\$0	Permanent Crop:	\$0
Total	\$152,980	Total	\$152,980

District:	40 - COR SD404 F06 H02 CO COF ST
Current Use/DFL:	No
Senior/Disability Exemption:	No
Total Acres:	0.50000

Ownership

2015 Taxable Value

Owner's Name	Ownership %
KKG ASSET HOLDINGS LLC	100 %

Sales History

Price	Grantee	Grantor	Excise #	# Parcels	Sales Document	Sale Date
	KKG ASSET HOLDINGS LLC	REYKDAL, GORDON P ETUX	2011-1492	1	2011-1492	10/06/11
\$350,0	REYKDAL, GORDON P ETUX	SATTERLUND, GARY M ETUX	2008-662	1	2008-662	04/24/08
\$80,0	SATTERLUND, GARY M ETUX	BLEILER, COLIN H. ETUX	2227	1	2227	07/01/96

Building Permits

Permit No.	Date	Description	Amount
2009-00237	6/18/2009	RESOB 100% 12/03/09 SF GARAGE 1296 SQFT, LOFT SHOP 700 SQFT	\$70,958.00

Historical Valuation Info

Year	Billed Owner	Land	Impr.	PermCrop Value	Total	Exempt	Taxable
2015	KKG ASSET HOLDINGS LLC	\$72,500	\$80,480	\$0	\$152,980	\$0	\$152,980
2014	KKG ASSET HOLDINGS LLC	\$72,500	\$80,480	\$0	\$152,980	\$0	\$152,980
2013	KKG ASSET HOLDINGS LLC	\$65,000	\$82,760	\$0	\$147,760	\$0	\$147,760
2012	KKG ASSET HOLDINGS LLC	\$65,000	\$82,760	\$0	\$147,760	\$0	\$147,760
2011	REYKDAL, GORDON P ETUX	\$65,000	\$82,760	\$0	\$147,760	\$0	\$147,760

View Taxes

Parcel Comments

Date	Comment
09/10/14	SENT OFFICIAL NOTICE OF VALUE, 9/5/2014; 14 FOR 15
11/14/13	SENT OFFICIAL NOTICE OF VALUE, 11/14/2013; 13 FOR 14
11/19/10	SENT CHANGE OF VALUE NOTICE, 11/19/2010; 10 FOR 11
11/29/06	SENT CHANGE OF VALUE NOTICE 11/29/06; 06 FOR 07

Property Images

Click on an image to enlarge it.





1.0.5642.25433 TX_RollYear_Search: 2015



KITTITAS COUNTY PERMIT CENTER 411 N. RUBY STREET, ELLENSBURG, WA 98926

RECEIPT NO.:

00027290

COMMUNITY DEVELOPMENT SERVICES

(509) 962-7506

PUBLIC HEALTH DEPARTMENT

(509) 962-7698

DEPARTMENT OF PUBLIC WORKS

(509) 962-7523

Account name:

022255

Date: 9/30/2015

Applicant:

REYKDAHL, GORDON ETUX

Type:

check

10516

Permit	Number
CB-15-0	00012

Fee Description	-	Amount
PARCEL COMBINATION		50.00
	Total:	50.00